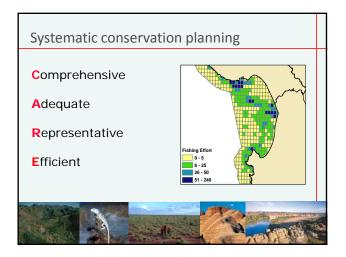


What is systematic conservation planning? Guides decisions about the location, configuration, and management of *conservation areas*Efficient, repeatable, transparent, and equitable

 By explicitly incorporating socioeconomic costs into SCP, we can avoid costly conservation mistakes

process for making conservation decisions





Selecting conservation areas

Objective Function of the Minimum Set Problem:

- Minimise the overall "cost"
- Subject to the constraint that all conservation feature targets are met (e.g., 20% of each habitat type in the analysis)



Why use a decision support tool?

- There are many different site selection configuration possibilities – hard to find by hand
- Tools find many possible solutions, more quickly
- Consider multiple factors (costs, biodiversity, spatial constraints)
- Systematic, repeatable, transparent



Marxan is a DST that is capable of:

- Addressing core SCP principles
 representation, cost efficiency, spatial constraints, complementarity, etc.
- Identifying multiple good solutions, even to very large problems
- Systematic, repeatable and transparent area selection
- · Easy to use
- FREE

Decision-support tool, not a decision-maker!

Socio-economic "cost"

- Including socio-economic costs minimises impacts on resource users, reduces conflicts
- For use in planning, cost data have to be spatially explicit at a scale fine enough to differentiate areas



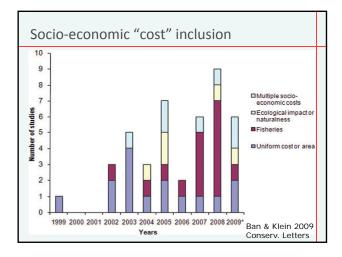
Does not necessarily refer
 to dollar values

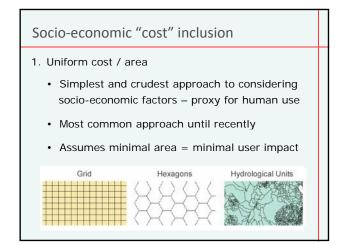
Socio-economic "cost" inclusion

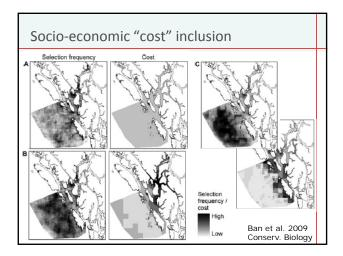
Basic approaches to developing a cost layer:

- 1. Uniform cost / area
- Single measure (acquisition, management, transaction, damage, or opportunity costs)
 – focus on fisheries as cost
- 3. Multiple socio-economic costs
- 4. Measures of naturalness or ecological impact of human activities

(Ban & Klein 2009 Conservation Letters)







Socio-economic "cost" inclusion

2. Fisheries as cost

- Opportunity costs commonly used (commercial / recreational catch, effort, value, boat density, number of trips, planning unit importance, etc.)
- Areas with more catch or effort = higher cost
- Could also consider acquisition, management, transaction, damage or other opportunity costs



Socio-economic "cost" inclusion

3. Multiple socio-economic costs


- Representing many different human uses into one cost layer
- Feasible where human uses can measure cost in comparable units
- Wherever multiple human uses are combined into one layer, Marxan cannot achieve equity



Socio-economic "cost" inclusion

- 4. Measures of naturalness or ecological impact
 - Rather than directly mapping human activities, the ecological impact of each activity is mapped
 - Conservation is easier or more effective where there has been less human impact
 - Marxan minimises the ecological impact (all else being equal)



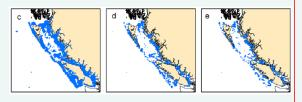


Halpern et al. 2008 Science

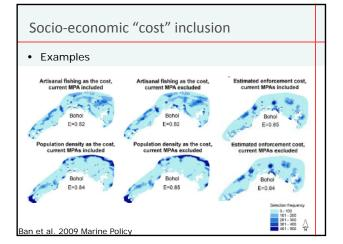
Socio-economic "cost" inclusion

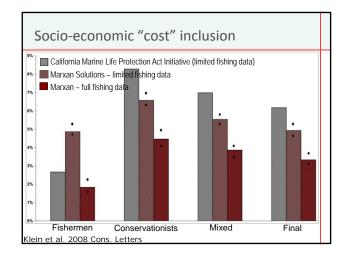
5. Other options


• Set targets for the inclusion of human use areas in Marxan scenarios, rather than casting human uses as costs



Ban & Vincent 2009 PLoS One







| Hame About EBM Tools | Please enter your search criteria: (Tools that match any of the criteria will be returned) | Begin Search Reset |
|---|---|-------------------------|
| Search the Database Browse the Database | Teol name containe: >200 too | Is in the database |
| Land Use Watershee Dispersal a Hazard As Socioecon Stakehold Fisheries I Model Dev | ion and Restoration Site Selectic Planning, Urban Planning, and Si I and Marine Ecosystem Models and Habitat Models sessment and Resiliency Plannir | mart Growth ng Tools |



